### **SPECIFICATION**

### Arc 6

Fine: 0.3s, Tracking: 0.1s \*4

T-P Sensor, Auto Detect and Correct

Manual Input, Auto Correction

Absolute Encoding

	, , , ,
TELESCOPE	
Length	154mm
Objective Lens Diameter	Telescope: 45mm EDM: 50mm
Magnification	30X
Image	Erect
Field of View	1°30'
Resolving Power	3"
Mini. Focus	1.0m
DISTANCE MEASUREMENT	
Single Prism	5000m *1
Non-Prism	1500m*²
Accuracy -Prism Mode	±(2mm+2ppm x D)m.s.e. *3
-Non-Prism Mode	0-800m:±(3mm+2ppm x D)m.s.e. *3
	800m-1500m: ±(5mm+3ppm x D)m.s.e. *3

#### ANGLE MEASUREMENT

Atmospheric Correction

Measuring Time

Prism Constant

Method

Detecting System	H: 2 sides, V: 2 sides	
Min. Reading	0.5", 1", 5", 10" selectable	
Accuracy	2"	
Diameter of Circle	79mm	
Vertical Angle 0°	Zenith 0°/Horizontal: 0°	
Unit	360°/400gon/6400mil	
DISPLAY		
Size	3.5", 320*240 Dot Matrix	
No.of Display	2 Color Screens	
Keyboard	Alphanumeric	
THE CORRECTION		_

#### TILT CORRECTION

Tilt Sensor	Dual Axis
Method	Liquid Electric
Range	±3'
Setting unit	1"

#### LEVEL SENSITIVITY

ORTICAL DULBANAET (ORTICALAL INTERNAL LACER DULBANAET)		
Circular Level	8'/2mm	
Plate Level	30"/2mm	

#### OPTICAL PLUMMET (OPTIONAL: INTERNAL LASER PLUMMET)

Image	Erect
Magnification	3X
Focusing Range	0.3m ~ ∞
Field of View	5°

#### DATA STORAGE & INTERFACE

DAIA STORAGE & INTERRACE	
Storage	Internal Memory: 4MB; SD card: max.32GB
Data Interface	RS232C/SD card/Mini USB

GENERAL	
Laser Class *5 -EDM	Class IIIA
-Laser Plummet	Class II
Working Temperature	-20°C ~ +50°C
Battery Type	Rechargeable Lithium Battery
Battery Voltage	DC 7.4V
Working Time	8h
Water & Dust Proof	IP55

\*1. Good condition: No haze, visibility about 40km, overcast, no scintillation.
\*2. With Kodak Grey Card white side (90% reflectivity).
\*3. D stands for distance.

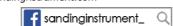
Dealer Info

\*4. Typically, under good condition, non-prism
\*5. According to FDA21 CFR Ch.1 §.1040.

# SANDING

#### SANDING OPTIC-ELECTRICS INSTRUMENT CO.,LTD

Add: 7/F, No.39 Si Cheng Road, Tian He IBD Guangzhou 510663,China Tel: +86-20-23380888 Fax: +86-20-23380800 E-mail:export@sandinginstrument.com http://www.sandingnstrument.com



### **STANDARD PACKAGE COMPONENTS**

Carrying Case X 1 Screw Driver X 1 Charger X 1 Wiping Cloth X 1 Battery X 2 Lens Cover X 1 Rain Cover X 1 SD-Card X 1 Mini USB Cable X 1 Multi-port Cable X 1 User Manual X 1 Adjusting Pin X 1 Warranty Card X 1 Carrying Belt X 2 Plumb X 1 Reflecting Sheet X 1

#### **OPTIONAL ACCESSORIES**





TPS26 Single Prism System

TK21SET Prism Set













CE

## **FEATURES**

### **PROGRAMS**



1500m reflectorless measuring range covers a most common scale in your field job. With a single prism, you can reach up to 5km quickly with 2mm + 2ppm accuracy.



Arc 6 adopts an absolute encoding system, which does not require initialization by 0 set, and delivers a precise and stable angle measurement with up to 2" accuracy.



The dual-axis tilt compensator monitors the inclination of both X and Y axes, and then correct the horizontal and vertical angle reading automatically with a stile scale of 3'.



3.5" high definition color screen and 2 sides of alphanumeric keyboards provides clear images and convenient operation even under strong sunlight.

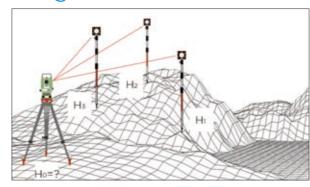


Arc 6 provides various options for data transfer such as SD card. USB and RS232 serial port.



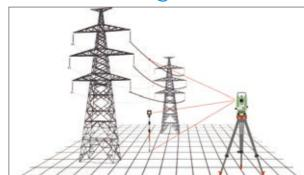
T-P Sensors allows user to detect the surrounding temperature and air pressure hence correct the atmospheric error for distance measurement.

## Height Transfer



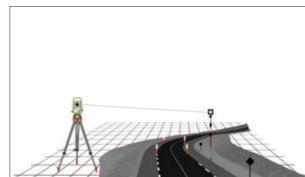
This function determines the height of the instrument from measurements to a maximum of 5 target points, with known height, in two faces. For instance, in the field, we can measure the elevation of the station point on condition that we lost the elevation due to some man-made

### Remote Height



It lets you measure inaccessible high points. Place a reflector anywhere below the height you want to measure, enter the reflector height, target it, measure the distance, and then target the high point. The total station calculates the height difference between the ground and high points.

### Road



This program allows you easily to define a line or curve or spiral as a reference for measurements and stake outs. It supports chainages, as well as incremental stake out and offsets, greatly simplifying road construction in field.



















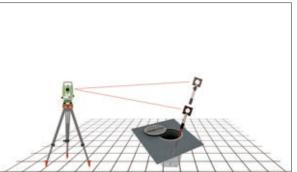








Hidden Point



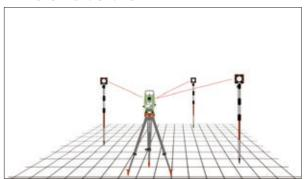
This function allows measurements to the points that is not directly visible, using the special hidden-point rod, for instance, the bottom of a well. Users can acquire the coordinate by taking measurements to the two prisms with a known distance between them and the distance to the bottom of the well.

### Reference Line/Arc



This program facilitates the easy stake out or checking the lines for buildings, sections of road, simple excavations, etc. A reference line can be defined by referencing a known base line. The reference line can be offset either longitudinally, in parallel or vertically to the base line, or be rotated around the first base point as required.

### Free Station



This application is used to determine the instrument position from measurements to a minimum of two known points and a maximum of five known points, which is widely used in detailed surveying.